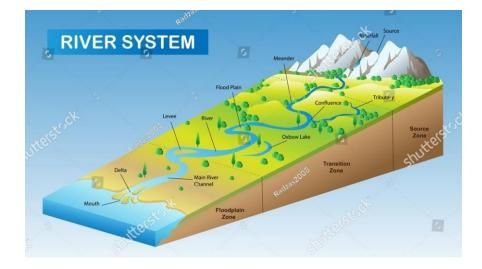
TOP 25 MCQ5 INDIAN RIVERS

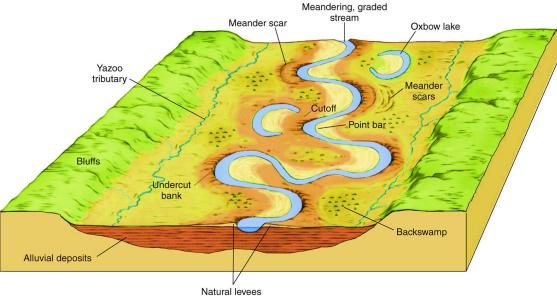
SSP ack

SSBCrack

RUBY MA'AM

Indian River System





Copyright © 2005 Pearson Prentice Hall, Inc.

Which Of The Following Rivers Of Uttar Pradesh Has Been Declared A 'Biological Disaster' Due To Environmental Pollution

- A. Yamuna
- B. Sai
- C. Gomati
- D. Tamsa

Which Of The Following Rivers Of Uttar Pradesh Has Been Declared A 'Biological Disaster' Due To Environmental Pollution

A. Yamuna

B. Sai
C. Gomati
D. Tamsa
Gomti River Has Become The Most Polluted River In Uttar Pradesh. Monitoring By The State Authorities Shows That The Water If Unfit For Even Bathing And This Has Been Common Knowledge Since 2010. The Extent Of Pollution Is Destroying The River's Biodiversity.

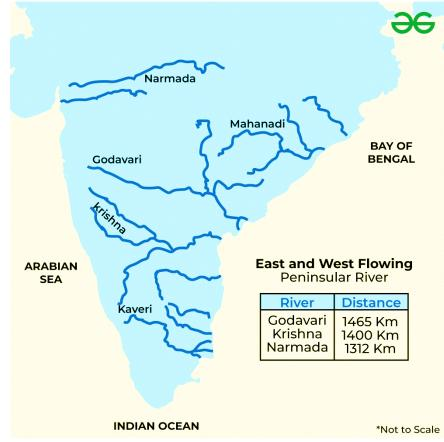
Which Of Following Rivers Of India Does NOT Originate From Western Ghats

- A. Godavari
- B. Tapti/Tapi
- C. Kaveri
- D. Kabam

Which Of Following Rivers Of India Does NOT Originate From Western Ghats

- A. Godavari
- B. Tapti/Tapi
- C. Kaveri
- D. Kabam

Tapi River is located to the south of the Narmada River and flows westwards before draining into the Arabian Sea. Its origin is the Satpura Range.



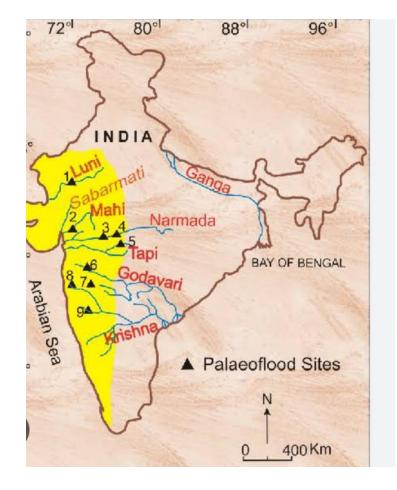
In Which Of Following Rivers, Upper Course Contains Freshwater But Saline Water Flowing At The Lower Part

- A. Barak River
- B. Luni river
- C. Ghaggar River
- D. None of the above

In Which Of Following Rivers, Upper Course Contains Freshwater But Saline Water Flowing At The Lower Part

- A. Barak River
- B. Luni river
- C. Ghaggar River
- D. None of the above

Luni River Originates In The Pushkar Valley Of The Aravalli Range. The Upper Course Contains Freshwater But Saline Water Flowing At The Lower Part Of The Luni River

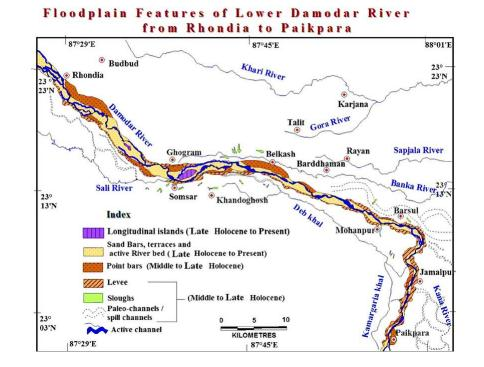


Which Of Following Rivers Is Famous For Its Fault Valley Drainage

- A. Chambal
- B. Damodar
- C. Gandak
- D. Ramganga

Which Of Following Rivers Is Famous For Its Fault Valley Drainage

- A. Chambal
- **B.** Damodar
- C. Gandak
- D. Ramganga



Narmada, Tapi, Damodar, and Mahanadi rivers flow from the fault. River Damodar is known as "Bengal's sorrow" because of its ravaging floods in the plains in West Bengal.

Which Of Following Rivers Are In A Trans Himalayan River

- A. Jhelum
- B. Sutlej
- C. Ganga
- D. Ravi

Which Of Following Rivers Are In A Trans Himalayan River

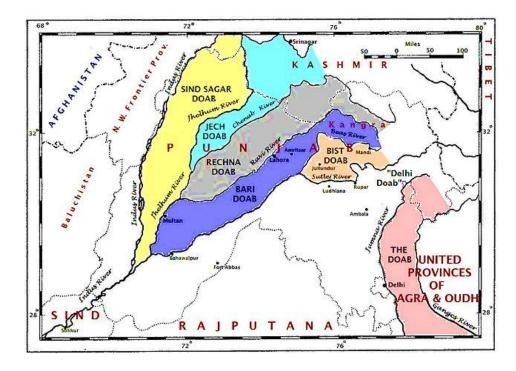


The Fertile Land Between Two Rivers Is Called

- A. Drainage basin
- B. Watershed
- C. Doab
- D. Lowland or terrain

The Fertile Land Between Two Rivers Is Called

- A. Drainage basin
- B. Watershed
- C. Doab
- D. Lowland or terrain



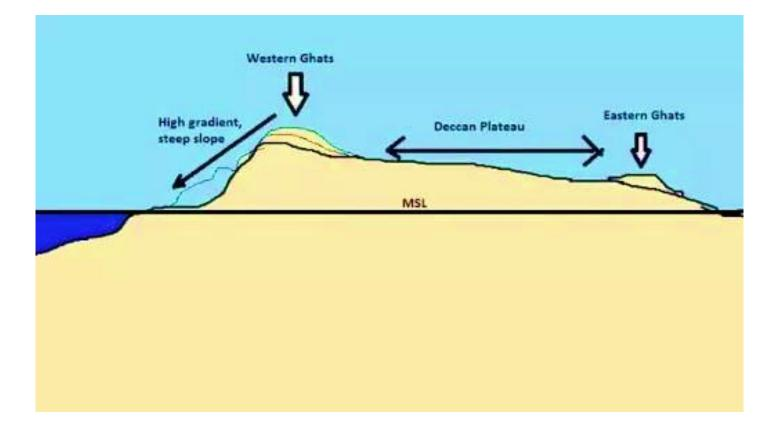
Doab Is A Tract Of Land That Lies Between Two Conflating Rivers. Punjab Is A Land Between Five Rivers.

Most Of The Rivers Flowing Westward From The Western Ghats Do Not Form Deltas Because

- A. Of The High Gradient
- B. They Are Too Slow
- C. They Are Not Perennial
- D. There Is No Vegetation

Most Of The Rivers Flowing Westward From The Western Ghats Do Not Form Deltas Because

- A. Of The High Gradient
- B. They Are Too Slow
- C. They Are Not Perennial
- D. There Is No Vegetation



SSBCrack

Which Of The Following River Originates As Well As Ends In The Territory Of India

- A. Brahmaputra
- B. Indus
- C. Kosi
- D. Chambal

Which Of The Following River Originates As Well As Ends In The Territory Of India

- A. Brahmaputra
- B. Indus
- C. Kosi

D. Chambal

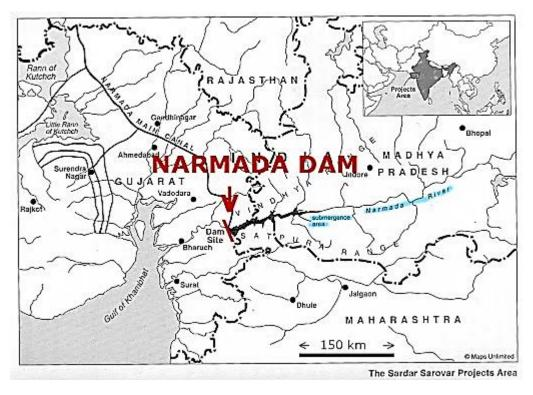
Chambal River Is The Main Tributary Of The Yamuna River And Rises In The Vindhya Range Just South Of Mhow, Western Madhya Pradesh State. It Flows From The North Into The Southeastern Rajasthan State. It Originates As Well As Ends In The Territory Of India.

Indira Sagar Dam Located In Madhya Pradesh Is Built On Which Of The Following River

- A. Yamuna
- B. Chambal
- C. Narmada
- D. Krishna

Indira Sagar Dam Located In Madhya Pradesh Is Built On Which Of The Following River

- A. Yamuna
- B. Chambal
- C. Narmada
- D. Krishna



Which Of Following River Is The Home For Freshwater Dolphins

- A. Brahmaputra
- B. Yamuna
- C. Ganga
- D. Sabarmati

Which Of Following River Is The Home For Freshwater Dolphins

- A. Brahmaputra
- B. Yamuna
- C. Ganga
- D. Sabarmati



The **Ganges River Dolphin** Can Only Live In Freshwater. Dolphins Are One Of The Oldest Creatures In The World. Ganges River Dolphins Once Lived In Ganges-Brahmaputra Meghna And Karnapuli Sangu River Systems Of Nepal, India, And Bangladesh. It Is Said That The Species Is Extinct From Most Of Its Early Distribution Ranges.

At Which Place Does Alaknanda & Bhagirathi Meet & Take The Name Ganga

- A. Devprayag
- B. Allahabad
- C. Haridwar
- D. Rishikesh

At Which Place Does Alaknanda & Bhagirathi Meet & Take The Name Ganga

- A. Devprayag
- B. Allahabad
- C. Haridwar
- D. Rishikesh



The River Brahmaputra Is Known As _____ As It Enters Arunachal Pradesh

- A. Dibang
- B. Dihang
- C. Subansiri
- D. Dhansiri

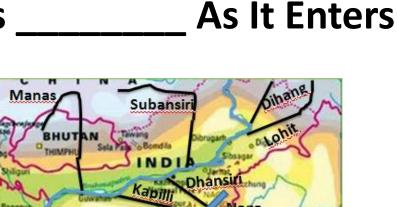
The River Brahmaputra Is Known As _____ Arunachal Pradesh

- A. Dibang
- B. Dihang
- C. Subansiri
- D. Dhansiri

Brahmaputra River Originates In Tibet And Flows As Tsangpo In Tibet Autonomous Region. Near Namcha Barua It Takes A South Trum And Enters India Making A Gorge And It Is Called Dihang In Arunachal Pradesh. From Here This River Is Joined By Tributaries Such As Dibang, Lohit And Kameng.

Ireres

INDIA



Barai

MYANMA

(BURMA

Mandalay

aro Khasi

Jaintia

The Satpura Range Is Situated Between Two West Flowing Rivers, They Are

- A. Narmada and Luni
- B. Narmada and Tapi
- C. Tapi and Mahi
- D. Mahi and Luni

The Satpura Range Is Situated Between Two West Flowing Rivers, They Are

- A. Narmada and Luni
- **B.** Narmada and Tapi
- C. Tapi and Mahi
- D. Mahi and Luni

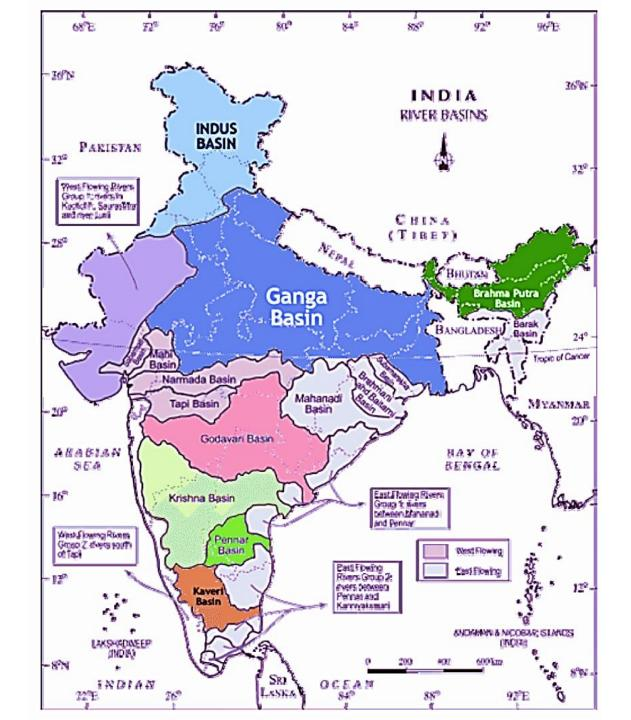
The Satpura Range Is Situated Between Two West Flowing Rivers, They Are Narmada And Tapi. The Narmada Originates In Eastern Madhya Pradesh (India) And Flows West Across The State, Through A Narrow Valley Between The Vindhya Range And Spurs Of The Satpura Range.

Correct Sequence Of Rivers In Terms Of Their Total Basin Area, In The Descending Order

- A. Ganga Indus Brahmaputra Godavari
- B. Indus Ganga Brahmaputra Godavari
- C. Brahmaputra Indus Ganga Godavari
- D. Indus Ganga Godavari Brahmaputra

Correct Sequence Of Rivers In Terms Of Their Total Basin Area, In The Descending Order

- A. Ganga Indus Brahmaputra Godavari
- B. Indus Ganga Brahmaputra Godavari
- C. Brahmaputra Indus Ganga Godavari
- D. Indus Ganga Godavari Brahmaputra



The Buckingham Canal Runs Through

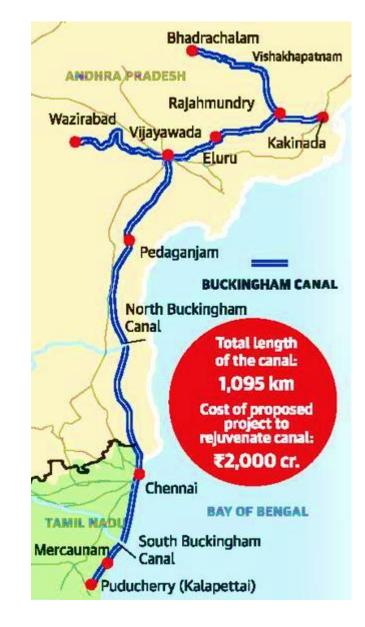
- A. Tamil Nadu And Karnataka
- B. Kerala And Andhra Pradesh
- C. Tamil Nadu And Kerala
- D. Andhra Pradesh And Tamil Nadu

The Buckingham Canal Runs Through

- A. Tamil Nadu And Karnataka
- B. Kerala And Andhra Pradesh
- C. Tamil Nadu And Kerala

D. Andhra Pradesh And Tamil Nadu

The Buckingham Canal Runs Through Andhra Pradesh And Tamil Nadu. The Buckingham Canal Is A 796 Kilometres Long Fresh Water Navigation Canal, Running Parallel To The Coromandel Coast Of South India From Kakinada In East Godavari District In Andhra Pradesh To Villupuram District In Tamil Nadu.



Which One Of The Following Pairs Is Correctly Matched

- A. Tulbul Project Himachal Pradesh
- B. Srisailam Project Tamil Nadu
- C. Papanasam Project Karnataka
- D. Ukai Project Gujarat

Which One Of The Following Pairs Is Correctly Matched

- A. Tulbul Project Himachal Pradesh
- B. Srisailam Project Tamil Nadu
- C. Papanasam Project Karnataka
- D. Ukai Project Gujarat
 - Ukai Gujarat Tulbul – J & K Srisailam – Andhra Pradesh Papanasam – Tamil Nadu

Which Of The Following Rivers Divides The 'Deccan Tableland' From Central Highland In Northern India

- A. Chambal
- B. Krishna
- C. Godavari
- D. Narmada

Which Of The Following Rivers Divides The 'Deccan Tableland' From Central Highland In Northern India

- A. Chambal
- B. Krishna
- C. Godavari
- D. Narmada



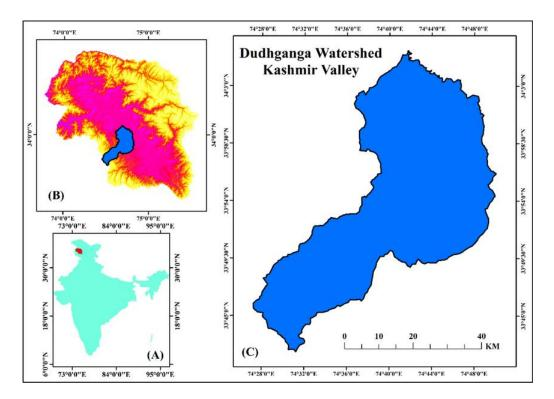
SSBCrack

"Doodh Ganga" River Is Located In

- A. Jammu and Kashmir
- B. Himachal Pradesh
- C. Uttarakhand
- D. West Bengal

"Doodh Ganga" River Is Located In

- A. Jammu and Kashmir
- **B.** Himachal Pradesh
- C. Uttarakhand
- D. West Bengal



The Doodhganga River Flows Through Batmalu Swamp Near Srinagar. River Doodhganga Is A Tributary Of The Jhelum.

Match List-I (Town) With List-II (River) And Select The Correct Answer Using The Codes Given Below The Lists:

A. 1243

B. 3421

C. 3241

D. 1423

List I	List II	
(Town)	(River)	
A. Nanded	1. Godavari	
B. Nellore	2. Tungbhadra	
C. Hospet	3. Musi	
D. Hyderabad	4. Penneru	

Match List-I (Town) With List-II (River) And Select The Correct Answer Using The Codes Given Below The Lists:

	Α.	1243	Lis
	B.	3421	(Tov
	0.		A. Nan
	C.	3241	B. Nello
D. 1423	1423	C. Hosp	
		D. Hyde	

List I	List II	
(Town)	(River)	
A. Nanded	1. Godavari	
B. Nellore	2. Tungbhadra	
C. Hospet	3. Musi	
D. Hyderabad	4. Penneru	

Nanded Town Is Situated On The Banks Of River Godavari. Nellore Town Is Situated On The Banks Of River Penneru. Hospet Town Is Situated On The Banks Of River Tungbhadra. Hyderabad Town Is Situated On The Banks Of River Musi.

Which One Of The Following Pairs Of Sea Ports And States Is Not Correctly Matched

- A. Kandla : Gujarat
- B. Paradip : Orissa
- C. Quilon : Kerala
- D. Kakinada : Maharashtra

Which One Of The Following Pairs Of Sea Ports And States Is Not Correctly Matched

- A. Kandla : Gujarat
- B. Paradip : Orissa
- C. Quilon : Kerala
- D. Kakinada : Maharashtra



The River Which Rises In The Kamarpet Hill In Chhotanagpur Plateau Of Bihar And Called "The River Of Sorrow" Is

- A. Mahanadi
- B. Damodar
- C. Krishna
- D. Godavari

The River Which Rises In The Kamarpet Hill In Chhotanagpur Plateau Of Bihar And Called "The River Of Sorrow" Is

- A. Mahanadi
- **B.** Damodar
- C. Krishna
- D. Godavari

The River Which Rises In The Kamarpet Hill In Chhotanagpur Plateau Of Bihar And Called "The River Of Sorrow" Is Damodar. Used To Flood Many Areas Of Bardhaman, Hooghly howrah And Medinipur Districts. Even Now The Floods Sometimes Affect The Lower Damodar Valley.

From North Towards South, Which One Of Following Is Correct Sequence Of Given Rivers In India

- A. Shyok Spiti Zaskar Sutlej
- B. Shyok Zaskar Spiti Sutlej
- C. Zaskar Shyok Sutlej Spiti
- D. Zaskar Sutlej Shyok Spiti

From North Towards South, Which One Of Following Is Correct Sequence Of Given Rivers In India

- A. Shyok Spiti Zaskar Sutlej
- B. Shyok Zaskar Spiti Sutlej
- C. Zaskar Shyok Sutlej Spiti
- D. Zaskar Sutlej Shyok Spiti



SSBCrack

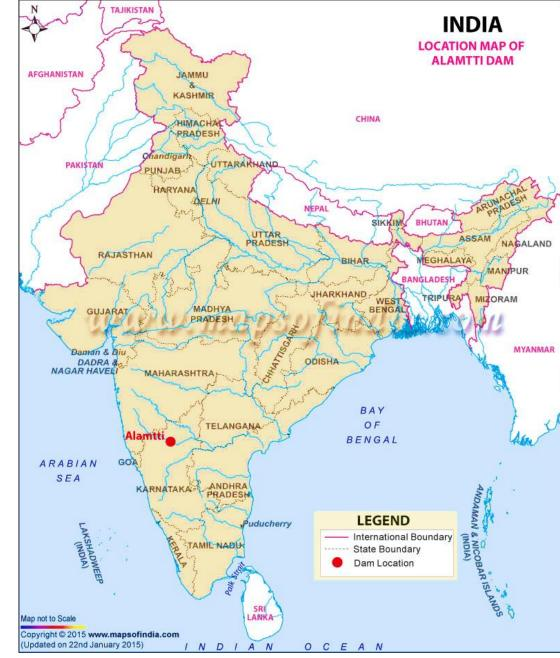
The Alamatti Is On The River

- A. Godavari
- B. Cauvery
- C. Krishna
- D. Mahanadi

The Alamatti Is On The River

- A. Godavari
- B. Cauvery
- C. Krishna
- D. Mahanadi

The Alamatti is on the river Krishna. The Alamatti reservoir built across River Krishna has reached the maximum level due to heavy rainfall in Maharashtra.



The Correct Sequence Of These Rivers When Arranged In The **ISBCreek** North – South Direction Is

1. Kishanganga 2. Ganga 3. Wainganga 4. Penganga

- A. 1234
- B. B. 2134
- C. C. 2 1 4 3

D. D. 1 2 4 3

The Correct Sequence Of These Rivers When Arranged In The North – South Direction Is

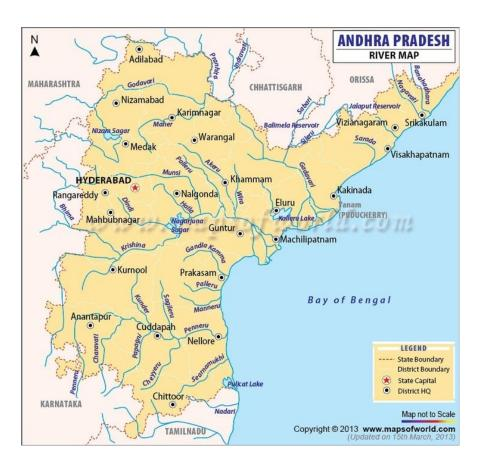
1. Kishanganga 2. Ganga 3. Wainganga 4. Penganga

A. 1234

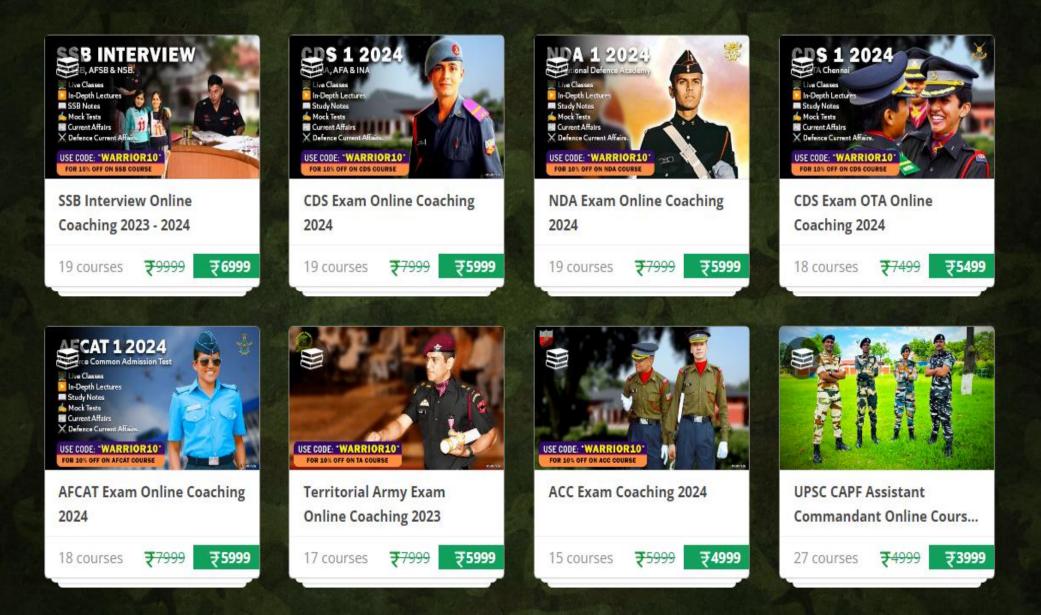
B. 2134

C. 2143

D. 1243



Choose from our Courses





India's Most Popular Portal for Defence Exam Preparation

